

UNIVERSITY OF CAMBRIDGE INTERNATIONAL EXAMINATIONS International General Certificate of Secondary Education

GEOGRAPHY 0460/43

Paper 4 Alternative to Coursework

May/June 2012

INSERT

1 hour 30 minutes

READ THESE INSTRUCTIONS FIRST

This Insert contains Fig. 2 for Question 1 and Figs 5 and 6 for Question 2.

The Insert is **not** required by the Examiner.



Fig. 2 for Question 1

Measuring equipment

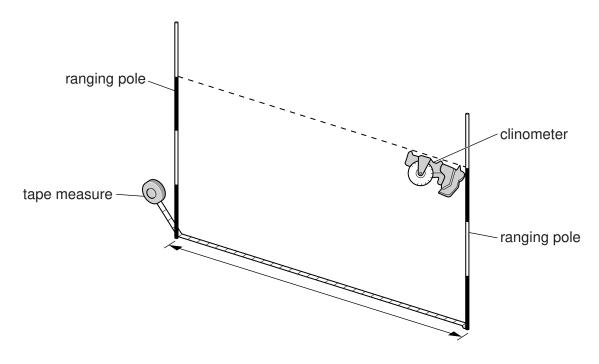


Fig. 5 for Question 2

Textbook model of land use

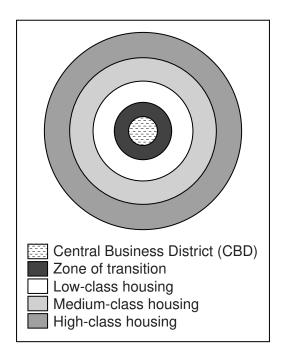
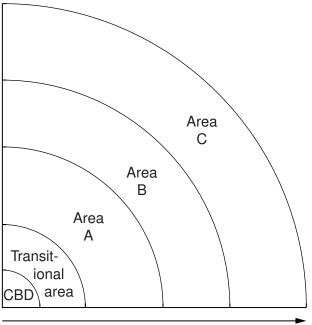


Fig. 6 for Question 2

Different housing areas used in the survey



Increasing distance from town centre

Key

Area A: terraced houses built

around 1900

Area B: semi-detached houses

built in the 1930s

Area C: detached houses built

since 2000

BLANK PAGE

Permission to reproduce items where third-party owned material protected by copyright is included has been sought and cleared where possible. Every reasonable effort has been made by the publisher (UCLES) to trace copyright holders, but if any items requiring clearance have unwittingly been included, the publisher will be pleased to make amends at the earliest possible opportunity.

University of Cambridge International Examinations is part of the Cambridge Assessment Group. Cambridge Assessment is the brand name of University of Cambridge Local Examinations Syndicate (UCLES), which is itself a department of the University of Cambridge.