

### **GEOGRAPHY**

Paper 4 Alternative to Coursework **INSERT** 

0460/42 May/June 2013

1 hour 30 minutes

### **READ THESE INSTRUCTIONS FIRST**

This Insert contains Figs 1, 2, 3, 4 and 6 and Table 1 for Question 1, and Photographs A and B, Fig. 8 and Tables 4 and 5 for Question 2.

The Insert is **not** required by the Examiner.

This document consists of 8 printed pages.



**UNIVERSITY** of CAMBRIDGE International Examinations

[Turn over

## Fig. 1 for Question 1

## Daily rainfall in October 2000

		Rainfall (mm)
Total September		141.0
October		
	1st	8.9
	2nd	0.0
	3rd	0.0
	4th	0.8
	5th	0.0
	6th	0.0
	7th	13.0
	8th	0.0
	9th	41.6
	10th	20.4
	11th	106.4
	12th	22.3
	13th	0.0
	14th	0.0
	15th	3.1
	16th	19.0
Total Octo	ber	369.0

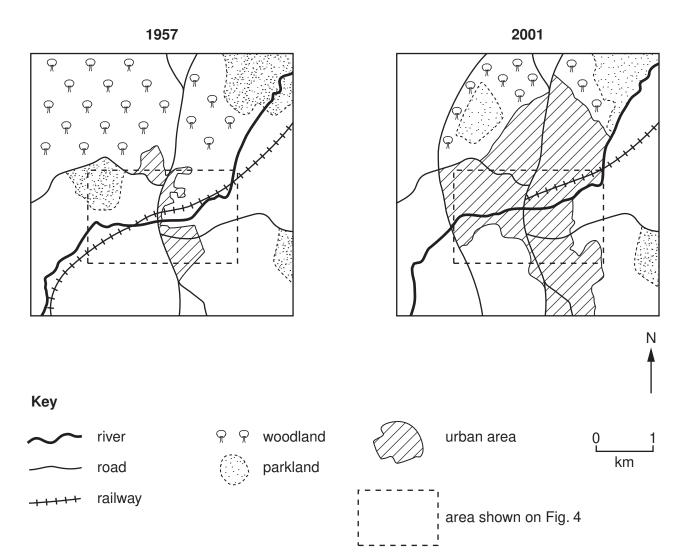
## Fig. 2 for Question 1

## Diary of the river flood

Day 1	It started to rain heavily about midday and rained until evening. The river level started to rise.
Day 2	The rain was less continuous but there were two very heavy showers. The river level went down but didn't return to its normal level.
Day 3	It started to rain heavily again in the afternoon and this continued all evening and through the night. The river level rose again and the rate of increase became more rapid.
Day 4	The rainfall continued through the night and the morning. It finally stopped raining about midday. The river overflowed onto the floodplain during the night and continued to flood the land even when the rain stopped.

# Fig. 3 for Question 1

## Changes in the area



[Turn over www.theallpapers.com

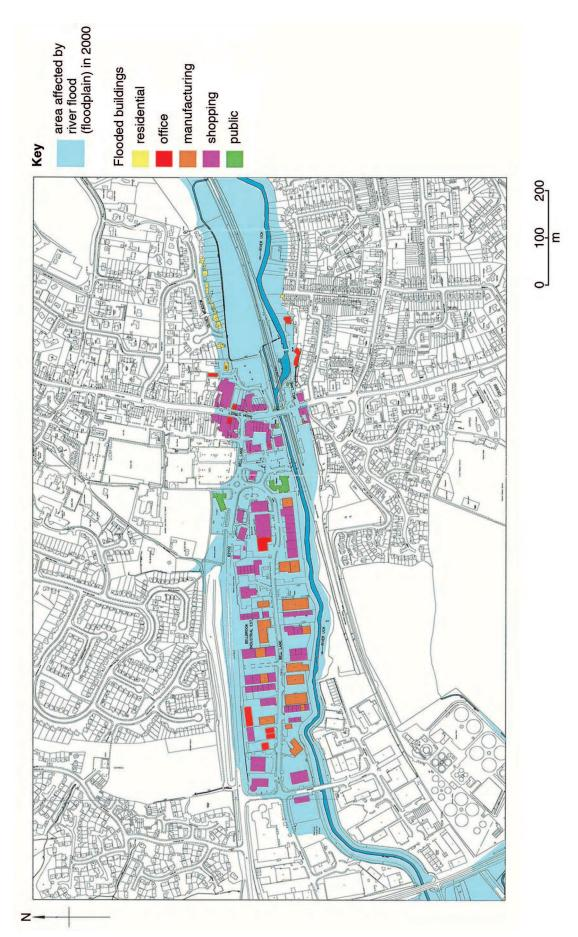


Fig. 4 for Question 1

### Table 1 for Question 1

## Uses of buildings on the floodplain in 2000 which were affected by flooding

Building use	Percentage of buildings	Number of buildings
Shopping	55	73
Residential	15	20
Office	14	19
Manufacturing	12	16
Public	4	5
Total	100	133

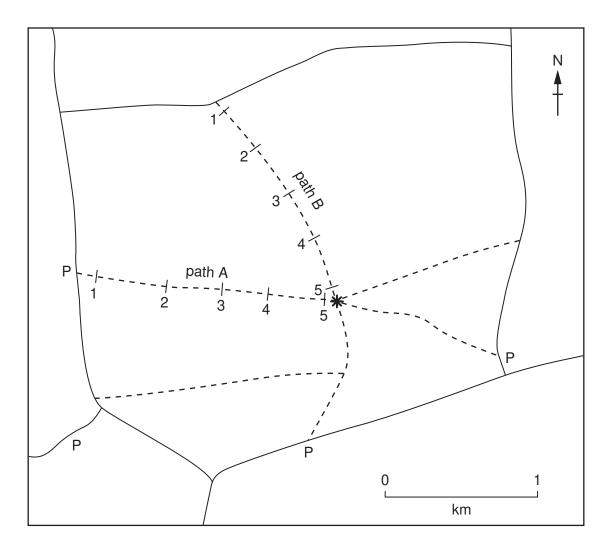
# Fig. 6 for Question 1

## **Business questionnaire**

We are investigating the effects of river flooding in October 2000 as part of our Geography coursework. Please will you answer the following questions?						
1. Were y	1. Were you given any warning that the river might flood your business?					
	2. How was your business affected by river flooding in October 2000? You may choose more than one response by ticking the box.					
	Loss of customers	Tick 🗸				
	Temporary closure of the building and re-location					
	Expense of repairing the building					
	Destruction of stock and equipment					
	Increased cost of insurance					
Thank you for your time.						

# Fig. 8 for Question 2

# Location of fieldwork sites



Key

- \* hilltop and tower
- --- path
- ---- road
  - P car park
  - $\sum_{i=1}^{n} 1$  sampling site

## Photograph A for Question 2

### **The Tower**



## Table 4 for Question 2

## **Results of pedestrian count**

Day: Wednesday Time: 10.00 –10.10 Weather: Misty, cloudy, rain showers Other information: Tower is closed

Path A: from the car park to the tower				
Site	Number of people			
Car park				
1	6			
2	6			
3	9			
4	7			
5	12			
Tower				


Path B: from the road to the tower				
Site	Number of people			
Road				
1	2			
2	3			
3	2			
4	4			
5	8			
Tower				

Day: Sunday Time: 10.00 – 10.10 Weather: Sunny, warm, dry Other information: Tower is open

Path A: from the car park to the tower				
Site	Number of people			
Car park				
1	45			
2	38			
3	36			
4	36			
5	50			
Tower				

Path B: from the road to the tower						
Site	Number of people					
Road						
1	16					
2	14					
3	13					
4	12					
5	27					
Tower						

### **Photograph B for Question 2**



### Table 5 for Question 2

#### Vegetation cover and bare soil

#### Path A: from the car park to the tower

Site	1	2	3	4	5
Vegetation cover (%)	14	22	10	23	0
Bare soil (%)	86	78	90	77	100

#### Path B: from the road to the tower

Site	1	2	3	4	5
Vegetation cover (%)	70	62	55	44	10
Bare soil (%)	30	38	45	56	90

Permission to reproduce items where third-party owned material protected by copyright is included has been sought and cleared where possible. Every reasonable effort has been made by the publisher (UCLES) to trace copyright holders, but if any items requiring clearance have unwittingly been included, the publisher will be pleased to make amends at the earliest possible opportunity.

University of Cambridge International Examinations is part of the Cambridge Assessment Group. Cambridge Assessment is the brand name of University of Cambridge Local Examinations Syndicate (UCLES), which is itself a department of the University of Cambridge.