


GEOGRAPHY

Paper 2 INSERT 0460/22 May/June 2014

1 hour 30 minutes



READ THESE INSTRUCTIONS FIRST


This Insert contains Photograph A for Question 3 and Photograph B for Question 4.


The Insert is **not** required by the Examiner.

The syllabus is approved for use in England, Wales and Northern Ireland as a Cambridge International Level 1/Level 2 Certificate.

This document consists of 3 printed pages and 1 blank page.







BLANK PAGE

Copyright Acknowledgements:

Question 2	Table 1 and Fig. 4	http://earthquakes.usgs.gov/earthquakes/
Question 3	Photograph A	David Kelly © UCLES.
Question 4	Photograph B	David Kelly © UCLES.
Question 5	Fig. 5	© http://epp.eurostat.ec.europa.eu/statistics_explained/index.php/Migration_and_migrant_population_statistics
Question 5	Table 3	© http://epp.eurostat.ec.europa.eu/portal/page/portal/population/data/mai
Question 6	Fig. 7	© www.miningtechnology.com/features

Permission to reproduce items where third-party owned material protected by copyright is included has been sought and cleared where possible. Every reasonable effort has been made by the publisher (UCLES) to trace copyright holders, but if any items requiring clearance have unwittingly been included, the publisher will be pleased to make amends at the earliest possible opportunity.

Cambridge International Examinations is part of the Cambridge Assessment Group. Cambridge Assessment is the brand name of University of Cambridge Local Examinations Syndicate (UCLES), which is itself a department of the University of Cambridge.